
NASA GIBS & Worldview

Discover our Trove of Visualizations

Matthew Cechini¹, Ryan Boller², Katie Baynes²

- Science Systems and Applications, Inc. (SSAI), ² - NASA GSFC









Worldview

KASA WORLDVIEW ≫ Layers (6)	All Aerosol Optical Depth Aerosol Single Scattering Albedo Arwas of No Data (mask) Blue Marbie Brightness Temperature Carbon Monoxide 	Air Quality Aerosol Optical Depth Carbon Monoside Corrected Reflectance Dust Score Fires and Thermal Anomalies Netric Acid	Ash Plumes Aerosol Oppical Depth Carrected Reflectance Fires and Thermal Anomalies Land Surface Reflectance Sulfur Disode Volcano Hazard	8	0	0	0
H	Drought. Corrected Reflectance Dams Drought Hazard Land Surface Reflectance Land Surface Reflectance Land Surface Temperature Peoppitation Estimate Tet	Dust Storms Aerosol Optical Death Dant Score Corrected Reflectance Land Surface Reflectance	Fires Aerosol Optical Depth Free and Thermal Anontalies Carbon Monovide Corrected Reflectance Earth at Night Land Surface Reflectance	t	I	1	
	Floods Connected Helfertance Doud Fraction Enaid Multi Layer Floo Cloud Phase Cloud Phase Cloud Pressure Deud Effective Radius	Severe Storms Corrected Reflectance Cloud Fraction Cloud Multi Layer Flag Cloud Phase Cloud Phase Cloud Pressure Cloud Effective Radius	Shipping Consider Heffectance Brightness Temperature Land Surface Reflectance See Ice See Surface Temperature				
2016 NOV 07 🔇 🔪	Smoke Plumes Aerosol Optical Depth Carbon Monoxide Connected Reflectance Fires and Thermal Anomalies Land Surface Reflectance	Vegetation Corrected Reflectance Forests, Mangrove Freezz / Thaw Gross Primary Productivity Heterotrophic Respiration Land Surface Reflectance	Other Areas of No Data (mask) Blue Marble Brightness Temperature Chlorophyll a Dams Earth at Night		, -152.50	2000 m 2000 m 94 LPSGS DAY MONTH	4326 * S _≡

-

~400 Products

Full/Native Resolution

NASA




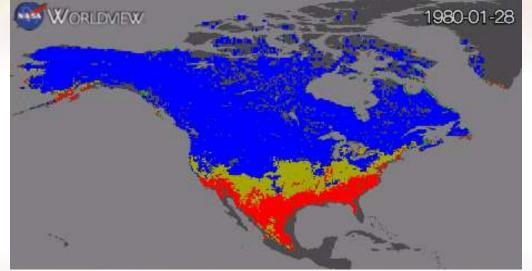


NASA


Near Real-Time

Full Mission






Freeze/Thaw 1980 - 2010









FEB 2017

Ш

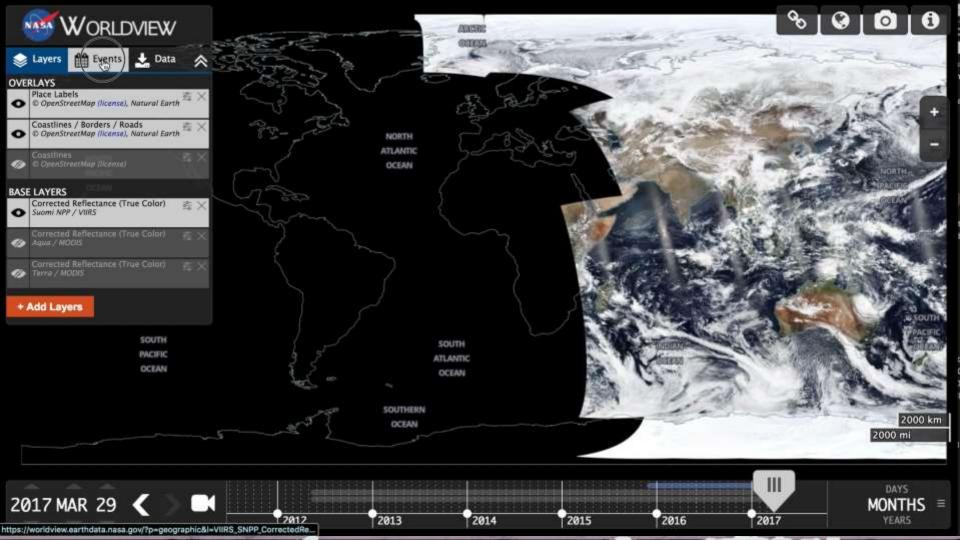
MAR

-117.2085', 196.1817' EPSG:4326 🛸

APR









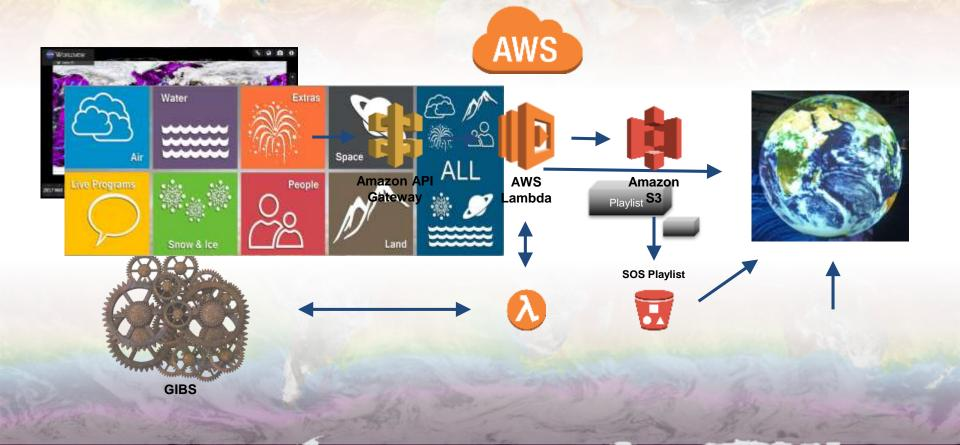
NASA






Prototype Capability

NASA





What's next?

Is this something that the SOS community is interested in?



Is there interest in a shared catalog for NASA SOS datasets?

How can we make this simple for you to use?

Are there imagery products or periods (e.g. weekly) we don't have that you would like to see?


Thank You!

Worldview

NASA



Email





https://worldview.earthdata.nasa.g ov https://earthdata.nasa.gov/gib

<u>S</u>

support@earthdata.nasa.gov